

PURCHASE AND DOWNLOAD HUMMINBIRD MAPS FOR MANITOBA INSTANTLY

Humminbird ChartSelect lets you cherry-pick the lakes you fish the most.

Choose from an ever growing selection of some of Manitoba's most popular bodies of water...

Including Falcon Lake, Lake Winnipeg, Pine Falls, Red River, Lac du Bonnet, Lake of the Prairies and over 30 other lakes across the province.

Incredible 1-foot HD contour detail with exclusive Humminbird features.

Available for all GPS-equipped SOLIX and HELIX models.

> chartselect.humminbird.com



With the FREE Humminbird FishSmart App you can use your ChartSelect maps anywhere on the go, with real time location and exclusive Humminbird features.

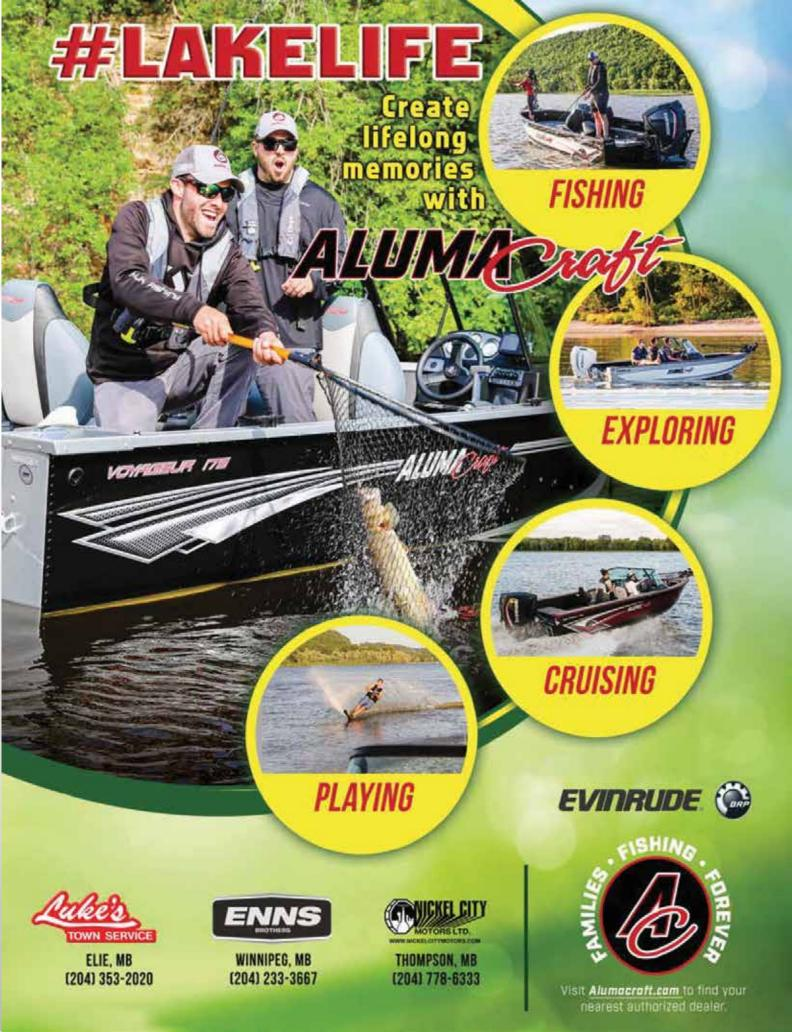




App Store is a service mark of Apple® Inc. registered in the U.S. and other countries Google Ray and the Google Play logo are trademarks of Google Inc.



SIMPLY, CLEARLY, BETTER.



Contents

What's New for 2020	. 2
Possible Changes	. 2
Licences	. 3
Fees	. 3
Exemptions	. 3
Outlets	. 3
General Regulations	. 3
Fishing Methods	. 3
Barbless Hooks	. 3
Angling and Ice Fishing	. 3
Ice Fishing Shelters	. 3
Fish Remains	. 4
Bait	
Aquatic Invasive Species	. 4
Dip Netting, Cast Netting, Seining, and Minnow Trapping	. 4
Spear Fishing	. 4
Bow Fishing	
Holding and Releasing Fish	
Competitive Fishing Events	
Buying and Selling Fish	. 4
Fishways (Fish Ladders)	. 5
Handling, Transport and Storage of Fish	
Border Waters	. 5
Limits	
Fishing Divisions Map and Seasons	
Southern Division Regulations	
Northwest Division Regulations	
North Central Division Regulations	
Northeast Division Regulations	
Status Indian Information	17
Manitoba Agriculture and Resource Development Offices	
Common Manitoba Fish Species	18
Master Angler Application	19

Regulations are also available online at www.manitobafisheries.com. New regulations are in **bold type**.

This publication is available in alternate formats, upon request.

What's New for 2020

The regulations in this guide are in effect on April 1, 2020. The following regulations are new for 2020.

- Lac du Bonnet Ponds all brown trout and tiger trout must be released.
- Wasp Lake all tiger trout must be released.
- Freshwater Drum limit is 10 and none may exceed 60 cm.
- Yellow Perch (Southern Division) limit is 25.
- Lake Winnipeg and its tributaries up to the first impassable barrier for fish all walleye and sauger shorter than 35 cm must be released.
- Red River from the Canada/US border to Lake Winnipeg and all tributaries between Lockport Dam and Lake Winnipeg - all walleye and sauger shorter than 35 cm must be released.
- Winnipeg River from Pine Falls Generating Station to Lake Winnipeg to and including Traverse Bay – all walleye and sauger shorter than 35 cm must be released.

Angling licences must now be purchased online. To purchase your licence please visit: www.manitobaelicensing.ca. Angling licences must be printed, signed and carried on you when fishing.



As Manitoba's newly appointed Minister of Agriculture and Resource Development, I welcome you to another year of world-class fishing in

Please use the information in this 2020 Manitoba Anglers' Guide to help plan your next angling adventure. If you are new to fishing in Manitoba, get ready for the many exciting angling opportunities that Manitoba has to offer.

To make your Manitoba fishing experience more enjoyable, our government will soon launch an electronic licensing system that will enable

Manitobans and visitors to our province to purchase an angling licence online, from the comfort of their own homes. Watch for more information at www.manitobaelicensing.ca.

Our government is working hard to keep aquatic invasive species out of our waters. If you are an angler or boater, please do your part to stop the spread of zebra mussels and other aquatic invasive species. Remember to clean, drain and dry your watercraft and equipment when leaving any body of water. Please dispose of all remaining bait and decontaminate your watercraft and equipment when you leave an Aquatic Invasive Species Control Zone.

Set fines for offences related to aquatic invasive species are in effect yearround. Please help us protect Manitoba's waters so current and future generations can enjoy our wonderful angling opportunities.

On behalf of the Manitoba government, I wish you a safe, fun-filled angling season. Whether you are a resident of Manitoba, or just visiting, please enjoy the many benefits that a day of fishing in Manitoba has to offer.

Original signed by

Honourable Blaine Pedersen Minister, Agriculture and Resource Development

Possible Changes

The following possible regulation changes are listed a year in advance to give anglers a chance to express their opinions. To comment on these possible changes, email: fish@gov.mb.ca or call (204) 945-6640.

- Marge Lake walleye limit is 2 and all walleye shorter than 35 cm must be released.
- Bradley Lake Provincial smallmouth bass limits and size restriction.
- Barbe Lake trout limit is 2 and all trout over 45 cm must be released.
- Mirror Lake trout limit is one, closed to all fishing from September 15 to and including October 31.

Pending Changes

The following changes fall under the Fisheries Act of Canada and require federal approval prior to becoming law.

- West Blue Lake will be added to the stocked trout waters list.
- Tees Lake will be added to the stocked trout waters list.
- Elgin Reservoir will be added to the stocked trout waters list.
- Lac du Bonnet Ponds no motors, except electric motors, may be used.
- Goose River from the water control structure downstream to Goose Lake will be added to the stocked trout waters list.
- Beaver Lake (Duck Mountains) will be removed from the stocked trout waters list.

Licence Fees (includes GST)

	Conservation	Regular
Resident Senior (Manitobans 65 and over)	. Free	See Resident regular licence
Resident (Manitobans age 16-64)	.\$19.20	Ü
Canadian Resident (age 16 and over)	.\$28.00	\$47.65
Non-resident (age 16 and over)	.\$37.85	\$62.35

Note: An administration fee will be added to all angling licence fees above, except Resident Senior Conservation Licence.

Note: Angling licences and fees are under review for the 2021 angling season.

Angling Licences

All persons, except those exempt below, who engage in angling, dip netting, cast netting, seining, minnow trapping, spear fishing, and bow fishing, must have a Manitoba Angling Licence on their person.

Licences are valid from May 1, 2020 through April 30, 2021. Licences must be signed to be valid, and are not transferrable or refundable. The time of licence validity has no impact on season dates. See page 8 for general season dates.

Manitoba Resident Seniors

A "Manitoba Resident Seniors Conservation Licence" is for seniors (65 and over) who have permanently resided in Manitoba for at least six months and is valid for a conservation limit of fish only. Manitoba seniors wanting a regular limit of fish must buy a regular resident licence.

Conservation Licence

A Conservation Licence entitles the holder to the same rights as a Regular Licence holder except for reduced limits for some species: 4 walleye/sauger, 4 pike, 1 lake trout, 1 channel catfish, 2 smallmouth bass and 2 stocked trout. Limits for other species remain the same.

Resident or Non-resident?

A resident is a person who has lived in Manitoba for the immediate past six months. A Canadian resident is a person who has lived elsewhere in Canada for the immediate past six months. Any person who has not lived in Manitoba or Canada for the immediate past six months is a nonresident and must purchase a non-resident licence.

LICENCE EXEMPTIONS

The following people may angle without a licence:

- Any youth under the age of 16 who has permanently resided in Manitoba for at least six months. Manitoba youth under the age of 16 have all the rights and privileges of those holding a Regular Licence, including their own regular limit of fish. All other regulations apply. Proof of age is required when checked by a Conservation Officer.
- Any Canadian resident or non-resident youth under the age of 16. The person must fish with a licence holder, or someone exempt from holding a licence, and their catch must be applied to the limit of that person. A Canadian resident or non-resident youth under 16 who wishes to have a separate limit must buy a licence.

STATUS INDIANS

Status Indians do not require an angling licence. They are exempt from angling regulations including seasons, limits, and gear restrictions when fishing for food. Proof of status is required when checked by a Conservation Officer or RCMP Officer (see page 17).

NATIONAL PARKS

A Manitoba Angling Licence is not valid for fishing in National Parks. Contact Parks Canada for details on fishing licences and regulations in National Parks. www.pc.gc.ca.

PURCHASE AN ANGLING LICENCE

A new online licensing system will be launching this year which will require Manitobans and visitors to our province to purchase an angling licence online. Angling licences must be printed, signed and carried on you when fishing. For more information and to purchase an angling licence visit: www.manitobaelicensing.ca.

Online angling licences may be purchased at some sporting goods and hardware stores, fishing centres, and lodges. Please check ahead as some vendors may not sell online angling licences.

General Regulations

Recreational fishing in Manitoba is governed by regulations made under The Provincial Fisheries Act and the Fisheries Act of Canada. This guide provides a summary of those regulations. The actual regulations in force, not necessarily those in this guide, shall apply. Regulations other than those under the Fisheries Act of Canada may also apply while fishing, e.g. regarding Aquatic Invasive Species, the use of boats, motors, vehicles, etc. For more details on regulations contact your local Manitoba Agriculture and Resource Development Office (see page 17).

- Open fires are prohibited in the Burning Permit Areas of Manitoba from April 1 to November 15, unless the fire is in an approved fire pit. If approved fire pits are not available, shore lunches and other meals must be cooked over a camp stove. For more information on Burning Permit Areas, contact your local Manitoba Conservation and Climate office.
- Littering is prohibited (under the Environment Act) and regulations are enforced by Manitoba Conservation and Climate.
- Open liquor (including beer) is prohibited in boats, vehicles and ice fishing shelters (under the Liquor and Gaming Control Act) and regulations are enforced by Manitoba Conservation and Climate.

FISHING METHODS

Recreational fishing includes angling, spear fishing, bow fishing, dip netting, seining, and minnow trapping. Techniques are those generally accepted by anglers. Under no circumstances may explosives, firearms, clubs, snagging, snaring, poisons, etc. be used.

BARBLESS HOOKS

In Manitoba, anglers must use barbless hooks. A barbless hook is a hook with no barbs or barbs that have been compressed to be in complete contact with the shaft of the hook. Barbless hooks may have barbs on the shank for holding bait. When you are fishing, the hooks attached to all your lines, whether in use or not, must be barbless. Barbed hooks may be kept in the tackle box.

ANGLING AND ICE FISHING

Angling is fishing with a hook and line. The use of any unusual or special gimmicks is often illegal and best avoided. Hooks or lures must not be spring-loaded.

Anglers may use only one rod and line, except during ice fishing when two may be used. Only two hooks or lures may be used per line. Anglers must, when fishing in open water, keep their line in sight at all times and when ice fishing stay within 50 m of the line.

ICE FISHING SHELTERS

Ice fishing shelters must be removed by March 14, 2021 on the Red River, by March 31 in the rest of the Southern Division and by April 15 in the Northwest, North Central and Northeast Divisions, or when requested to do so by a Conservation Officer due to unsafe ice conditions. All ice fishing shelters must clearly display the owner's name and address. Shelters must be stored or disposed of away from the shore and on private property. Manitoba Parks and Protected Spaces branch requires that ice fishing shelters in provincial parks meet size, location and use standards. For more information including specific details, please contact your local Manitoba Agriculture and Resource Development Office.

FISH REMAINS

Fish cleaning remains must not be left on beaches or shorelines. At sites such as boat launches, campgrounds, lodges, etc., fish remains must be placed in containers provided for that purpose.

BAIT

Night crawlers and earthworms may be used as bait in all fishing divisions in Manitoba. They may be imported to Manitoba in a sterile medium such as paper mulch, but not in soil. Dispose of unused worms in the trash.

Leeches, frogs and salamanders (water dogs) may also be used as bait in all divisions. However, they may not be imported.

Possession of crayfish is prohibited.

Offal (fish cleaning remains) may be used as bait in all divisions. Frozen or preserved bait fish may be imported and used in all divisions.

Live bait fish may not be imported into Manitoba.

Live bait fish may not be used or possessed in the Northwest, North Central and Northeast Divisions, including the Bloodvein and Gammon rivers. Live bait fish may be used and possessed in the Southern Division, except in the following areas:

- Stocked Trout Waters
- Duck Mountain Provincial Forest and Park
- Turtle Mountain Provincial Park
- Porcupine Provincial Forest
- Whiteshell Provincial Park
- Winnipeg River (from Seven Sisters Dam to the Ontario border)
- · Atikaki and South Atikaki Provincial Parks

Those anglers in possession of purchased live bait fish must have a Live Bait Fish Transfer and Use Receipt issued by the dealer. Anglers may catch their own bait fish, but must kill them before transporting them away from the water where they were caught.

Only the following fish may be used as bait:

chub trout-perch tullibee (cisco)
shiner stickleback sculpin
mudminnow fathead minnow darter
sucker bluntnose minnow dace

No angler may be in possession of more than 4 litres of bait fish of which no more than 15 dozen can be live bait fish (excluding suckers and tullibee, which have no limit).

Yellow perch, goldeye, and mooneye, that have been caught by angling, may also be used as bait and may be used as live bait fish where use of live bait fish is allowed. Anglers may only possess a legal limit of these species. Common carp, goldfish, and rainbow smelt, except for purchased frozen smelt, may not be used as bait.

Note: all bait (live or dead) possessed in an Aquatic Invasive Species Control Zone, must be disposed before leaving the shore.

AQUATIC INVASIVE SPECIES (AIS)

Set fines for AIS offences are in effect. To stop the spread of AIS, you must:

- CLEAN i.e., remove AIS and aquatic plants before leaving the shore of the waterbody.
- DRAIN all water from the watercraft and water-related equipment before leaving the shore. All drain plugs must be kept out while transporting watercraft over land.
- **3.** DRY completely or decontaminate water-related equipment before placing into another waterbody.
- 4. DISPOSE of all bait possessed in an AIS Control Zone prior to leaving the shore, regardless of a three day Live Bait Fish Transfer and Use Receipt.
- 5. DECONTAMINATE IF watercraft or water-related equipment were used last in an AIS Control Zone and before placing into another waterbody.

To learn more, visit: Manitoba.ca/StopAIS

DIP NETTING, CAST NETTING, SEINING, AND MINNOW TRAPPING

An angling licence is required while dip netting, cast netting, seining, or minnow trapping. In most waters these activities are allowed at any time of the year. Check for closures on specific waters in the divisional sections of this guide.

Species that may be kept include suckers, common carp, burbot, bullheads, tullibee, chub, shiners, darters, dace, fathead minnow, bluntnose minnow, mudminnow, trout-perch, stickleback, sculpin and whitefish. All other species must be released immediately. Live fish may not be transported away from the waters where they were caught. Fish must be dead before transporting. Water from the waterbody may not be transported away from the shore. General creel limits apply.

Dip nets may not be larger than one square metre. Seine nets and cast nets may not be larger than three square metres. Minnow traps must not be larger than 65 cm long and 35 cm in diameter, and must have the fisher's name and address marked on them.

SPEAR FISHING

Spear fishing is the taking of fish with a handheld spear or spear gun (pneumatic or rubber band powered) while swimming. Spear fishing is allowed in all areas of the province open to angling. For safety reasons do not spear fish near areas used for swimming, boat launching, or docking.

Angling seasons, limits and licence requirements apply. Fisher's may possess only one limit of fish, whether taken by spear fishing or angling.

You may not spear fish for sturgeon, largemouth bass, smallmouth bass, muskellunge, Arctic grayling, Arctic char, brown trout, rainbow trout, brook trout, splake or other trout hybrids. Only face mask, flippers and snorkel may be used to take the following species (i.e. no scuba equipment): walleye, sauger, pike, channel catfish, crappies, mooneye, goldeye, lake trout and whitefish.

Scuba or snorkelling equipment may be used for species other than those listed above. For safety courses and information please contact your local scuba dealer.

BOW FISHING

Bow fishing (the shooting of fish with archery equipment) is permitted for common carp and suckers only. Bow fishing is not permitted during the general closure. Angling seasons and licence requirements apply. A fish arrow and at least 20-kg test line must be used. Using a crossbow to fish is illegal.

HOLDING AND RELEASING FISH

Fish being legally retained may be held live only while you are actively fishing, and they must be held within 25 m of you.

If you release fish, they must be released unharmed into the water from which they were taken. They must not be tagged or marked in any way, unless authorized by a permit.

COMPETITIVE FISHING EVENTS

Persons and organizations holding fishing derbies or tournaments that have more than 25 participants must obtain a free Competitive Fishing Event Licence four weeks prior to the event. A licence can be obtained from one of our regional Manitoba Agriculture and Resource Development Offices (see page 17).

All participants must have a Manitoba Angling Licence unless exempt (see page 3). All walleye, sauger, trout, smallmouth bass, and channel catfish entered must be released. All fish caught and retained for use in a competitive fishing event are considered to be in possession and part of the angler's daily limit. Event organizers and all participants must adhere to the Aquatic Invasive Species Regulation under The Water Protection Act. Further restrictions may be imposed. Set fines for AIS offences are in effect.

BUYING AND SELLING FISH

Fish harvested while angling may not be bought, sold, traded or bartered. If you buy fish from a commercial fisher or retailer be sure to get a sales receipt or trade record at the time of sale. You must carry this receipt with the fish as proof of purchase.

General Limits

NOTICE OF INDIVIDUAL REGULATIONS

The possession and size limits listed below are general, provincial regulations, and apply to most Manitoba waters. A number of waters and fishing divisions in Manitoba have special, individual regulations. These exceptions and/or additions to the general regulations are found in the individual fishing divisions on pages 8-10; 13; 16-17.

Species	Conservation Licence	Regular Licence
Arctic Char		
Arctic Grayling - only one may exceed 4	0 cm3	3
Black Crappie	6	6
Brook Trout (except stocked trout wat	ers)	
- none may exceed 45 cm	1	1
Brown & Black Bullhead	25	25
Channel Catfish - none may exceed 60	cm1	4
Freshwater Drum - none may exceed 6	50 cm 10	10
Goldeye & Mooneye (either or combin	red)10	10
Lake Trout - only one may exceed 65 c	m1	2
Largemouth Bass	0	0
Muskellunge	0	0
Northern Pike (Jackfish)		
- only one may exceed 75 cm	4	6
Rock Bass		

Species	Conservation Licence	
Smallmouth Bass		
- only one may exceed 40 cm	2	4
Stocked Brook, Brown, & Rainbow 7	Trout;	
Splake & other Trout hybrids; & Arc	tic Char	
(any species or combination)		
- only one may exceed 45 cm	2	3
Sturgeon	0	0
Walleye (Pickerel) & Sauger (either of	or combined)	
- only one may exceed 55 cm	4	6
White Bass	25	25
Whitefish	25	25
Yellow Perch (Southern Division)	25 .	25
- all other divisions	no limit .	no limit
All Other Species	no limit	no limit

Limits and Possession

Fish are considered to be in possession if they are not immediately released into the water from which they were taken. Possession limits are the same as daily catch limits in Manitoba. You may possess no more than one limit of each kind of fish at any time. This includes all fish you have in hand, camp, transportation, at home or for use in a competitive fishing event. The limits on this page apply to most Manitoba waters. Special limits on specific waters are listed in the individual fishing divisions (pages 8-10; 13; 16-17).

FISHWAYS (FISH LADDERS)

Fishways are used to assist fish passage through, over or around barriers. Please respect these structures when in use and do not disturb the fish. Remember, it is a violation to fish (including dip netting, seining and minnow trapping) within 23 metres of a fishway.

HANDLING, TRANSPORT AND STORAGE OF FISH

Live fish may not be transported away from the waters where they were caught, except under the authority of a permit issued by Wildlife and Fisheries Branch.

Fish must not be handled, transported or disposed of in a way that will allow it to spoil. Water from the waterbody may not be transported away from the shore or used to transport or store fish.

Fish must be transported and stored so that the number, species, and size of fish can be determined. Six square centimetres of skin must be left on each fillet. Fish should not be transported or stored in a solid frozen block of fillets or in a processed state such as canned.

If due to extenuating circumstances, you need to transport fish belonging to another angler, in addition to your own limit, you must obtain a Fish Transportation Loadslip from a Manitoba Agriculture and Resource Development Office (see page 17).

Persons transporting fish into Manitoba that were caught outside Manitoba should obtain physical proof of the origin of the fish before it is transported.

Measuring a Fish

Total fish length is measured from the most anterior part of the head to the most posterior part of the tail laid flat (i.e. not pinched). See page 19 for an illustration. Note: 2.54 cm = 1 inch.

High Quality Management Waters

High Quality Management Waters may have reduced possession and size limits to protect and maintain high quality fisheries. They are listed in the individual fishing divisions (pages 8-10; 13; 16-17).

BORDER WATERS

Anglers who are on or in the immediate vicinity of lakes or rivers that cross a Manitoba border may have only a Manitoba limit of fish.

Anglers may have either a Manitoba or Ontario Angling Licence (or be exempt from holding one) to fish on all of Davidson Lake, Frances Lake, Garner Lake, High Lake, Mantario Lake, Moar Lake and Ryerson Lake, and either a Manitoba or Saskatchewan Angling Licence (or be exempt from holding one) to fish on all of Lake of the Prairies upstream from the Shellmouth Dam; only one licence is required.

Anglers who have an Ontario Angling Licence may fish on the Manitoba portion of Artery Lake without a Manitoba Angling Licence.

Catch and Release Tips

- Play your fish as little as possible.
- Return it to the water quickly.
- Don't hold it by the eyes or gills.
- Don't squeeze its belly.
- Never release fish that have been held on a stringer.
- Don't recommend fizzing of fish.

Licenced Outfitters

If you will be using an outfitter, please book with a licenced outfitter who is licenced to offer angling. A list of licenced outfitters is available online at: https://www.gov.mb.ca/sd/permits_licenses_approvals/licres-tourism-operators/index.html

World's Best Trophy Walleye Fishing



67% of all Master Angler Walleyes


Caught In Manitoba In 2019 May-October

- 88 were 30 inches or larger!
- 6 of the 12 largest caught in Manitoba!



If Trophy Walleye's your Game, then Budd's is the Name!™

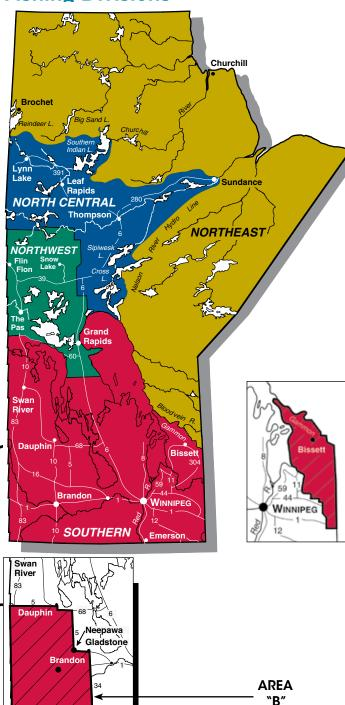




BILL'S LAKE | WALLEYE TRAILS | WILDLIFE PHOTOGRAPHY | NIGHT LING PARKLAND WATERFOWL | SOUTH SASKATCHEWAN CARP | MANITOBA MOOSE

SUBSCRIBE TODAY! www.hookedmagazine.ca

Fishing Divisions



SEASONS



Southern Division

Generally closed from April 6 to and including May 8, 2020. Season opens May 9, 2020.



Northwest Division

Generally closed from May 1 to and including May 15, 2020. Season opens May 16, 2020.



North Central Division

Generally closed from May 1 to and including May 15, 2020. Season opens May 16, 2020.



Northeast Division

Generally open to angling all year.

Southern Division Regulations

General Closure: April 6, 2020 to and including May 8, 2020. Season opens May 9, 2020. (refer to map at left for Southern Divisional boundaries). In 2021, the general closure in the Southern Division starts April 5, 2021 to and including May 14, 2021. Season opens May 15, 2021.

- Barbless hooks must be used.
- Use of live bait fish is allowed in some areas (see page 4).
- All lake trout must be released between September 15 to and including October 31.
- All lake trout over 65 cm must be released.

HIGH QUALITY MANAGEMENT

High Quality Management Waters in the Southern Division are listed below. All have limits of 4 walleye/sauger, 4 pike and 2 smallmouth bass with the exception of that portion of the Winnipeg River described below in which the limit is 0 for smallmouth bass.

- Saddle Lake
- Side Saddle Lake
- ♦ Winnipeg River from Ontario Boundary to Point Du Bois Dam (including Green Bay). All pike between 75 cm and 110 cm must be released.

STOCKED TROUT WATERS

No bow fishing, dip netting, or seining is allowed on stocked trout waters. In Duck Mountain Provincial Park, and in Porcupine Provincial Forest, all trout smaller than 35 cm must be released, except those caught in streams. Annual stocking lists are available from your local Manitoba Agriculture and Resource Development Office (see page 17).

The trout lakes, ponds and reservoirs listed below are open to fishing all year. All walleye, pike and smallmouth bass caught in these waters from April 6, 2020 to and including May 8, 2020 must be released. The trout creeks and rivers listed below are closed to all fishing from November 1 to and including April 15.

No motors may be used on those waters marked with an ~. No motors, except electric motors, may be used on those waters marked with an *.

* Antons Lake - trout limit is two. Bagguley Lake

Bear Lake (W of Caddy L)

Beautiful Lake

* Beaver Lake (Duck Mountain)

Birch River (E of Porcupine Forest)

Black Beaver Lake

Blueberry Pond

Bower Lake

Bowsman River

* Camp Lake (NE of Falcon Lake)

Childs Lake

* Corstorphine Lake - trout limit is one and all trout over 45 cm must be released, may only use artificial lures and flies.

Davidson Lake

Dorothy Pond

East Blue Lake (Duck Mountain)

* East Goose Lake (S of Roblin) trout limit is one and all trout over 45 cm must be released.

Eternal Springs (lower and upper ponds)

Forbes Lake - lake trout limit is one.

Garland River

Gass Lake (Porcupine Forest)

George Lake - lake trout limit is one. Glad Lake (Duck Mountain)

Gull Lake (Duck Mountain) Gull Pond (N of Camp Morton) Hadashville Pond

* Hunt Lake

Kinch Creek Kingfisher Lake

Lac du Bonnet Ponds - all brown trout and tiger trout must be released.

Lake 400

Laurie Lake

Limestone Pond

- * Little McBride Lake (NW of Boggy Ck)
- * Lyons Lake (S of W Hawk L)
- * McHugh Lake trout limit is one, may only use artificial lures and flies.

Milner Ridge Pond

Mirror Lake (Porcupine Forest) Nick Lake (Porcupine Forest)

North Duck River

O'Hanly Pond

Olson Lake (Porcupine Forest)

- ~ One Lake
- * Patterson Lake trout limit is one and all trout over 45 cm must be released. may only use artificial lures and flies.
- * Perch Lake (Duck Mountain) all bass and trout must be released.
- * Persse Lake trout limit is two, may only use artificial lures and flies.
- Pine River (Duck Mountain)
- * Pybus Lake trout limit is one and all trout over 45 cm must be released, may only use artificial lures and flies.

Quartz Pond Raspberry Pond

Reynolds Ponds Saskatoon Pond

* Shilliday Lake (Duck Mountain)

Snail Lake

Snowberry Pond South Duck River

* Spear Lake (Russell Reservoir) Steeprock River (Porcupine Forest)

Stony Creek (W of Neepawa)

Strawberry Pond

Tokaryk Lake

Tower Pond

Tugby Lake

* Twin Lakes - all trout must be released, may only use artificial lures and flies.

~ Two Lake (S. of Crowduck)

* Two Mile Lake (Duck Mountain)

* Vermilion Reservoir

Vini Lake (Porcupine Forest)
Wasp Lake - all tiger trout must be released.

* West Goose Lake - trout limit is one and all trout over 45 cm must be released, may only use artificial lures and flies.

West Hawk Lake

Whiteshell River between West Hawk and Caddy lakes - all trout must be released.

* William Lake (S of Boissevain)

Dauphin Lake including that portion of the Mossy River to municipal road 107 west and all inflowing tributaries - the walleye/sauger limit is 4 and all walleye between 45 cm and 70 cm must be released. All inflowing tributaries and those parts of Dauphin Lake within 1 km of their mouths are closed to all fishing, including dip netting from March 1 to and including May 8. The remaining parts of Dauphin Lake remain open in March and are closed to all fishing from April 1 to and including May 8.

Dog Lake Drain - closed to all fishing, including dip netting, from April 1 to and including May 8.

Duck Mountain Provincial Park - walleye limit is 4. All pike over 75 cm must be released. See Beaver, Glad, Singush, Verrall, and Wellman lakes for specific regulations.

Dufaults Creek - closed to all fishing, including dip netting, from April 1 to and including May 8.

- ◆ Falcon Creek closed to all fishing, including dip netting, from April 1 to and including May 31.
- ♦ Flintstone Lake walleye limit is 4.
- ♦ Garner Lake walleye limit is 4.
- ♦ Gem Lake walleye limit is 4.

Glad Lake - all arctic char must be released. Only 1 pike may exceed 75 cm.
Gull Lake (near Beaconia) - all pike over 60 cm must be released.

♦ Hamilton Creek - closed to all fishing, including dip netting, from April 1 to and including May 31.

Hamlin Drain - closed to all fishing, including dip netting, from April 1 to and including May 8.

♦ Happy Lake - walleye limit is 4.

Lake Irwin - pike limit is 4 and all pike over 75 cm must be released.

Lake of the Prairies and its tributaries, including the Shell River west of PTH 83 - walleye limit is 4; all walleye between 45 cm and 70 cm must be released. All pike over 75 cm must be released. Anglers may fish with either a Manitoba or Saskatchewan angling licence upstream from the Shellmouth Dam (see border waters - page 5).

Lake St. Andrews - all smallmouth bass must be released.

Lake St. George - all walleye between 45 cm and 70 cm must be released. All pike over 75 cm must be released.

Lake Winnipeg - anglers may retain only 1 walleye longer than 70 cm per year. Licence holders who catch and retain one of these fish must immediately record the date on the back of their licence.

Lake Winnipeg and its tributaries up to the first impassable barrier for fish - all walleye and sauger shorter than 35 cm must be released.

Lake Winnipegosis and its tributaries - the walleye limit is 4 and all walleye between 45 cm and 70 cm must be released.

Limestone Bay (on Lake Winnipeg) - closed to fishing all year.

Lonely Lake Drain - closed to all fishing, including dip netting, from April 1 to and including May 31.

- ♦ Long Lake walleye limit is 4.
- ♦ Manigotagan Lake walleye limit is 4.

Marge Lake - all walleye must be released.

Mary Jane Reservoir - walleye limit is 4 and all walleye shorter than 35 cm must be released. Black crappie limit is 4.

Mink Creek - see Dauphin Lake.

Minnedosa Lake - see Wahtopanah Lake.

Minnewasta Lake - walleye limit is 4; all walleye shorter than 35 cm must be released.

Moose Lake (near Sprague) - all walleye shorter than 35 cm must be released.

North Steeprock Lake - walleye limit is 2 and all walleye between 45 cm and 70 cm must be released. All pike over 75 cm must be released.

♦ Obukowin Lake - walleye limit is 4.

Ochre River - see Dauphin Lake.

DIP NETTING AND SEINING RESTRICTIONS

General regulations on dip netting and seining can be found on page 4. No dip netting or seining is allowed in any stocked trout waters. In Nopiming and Whiteshell Provincial Parks, and the Rennie River near Rennie, dip netting and seining for suckers and all species other than bait fish are prohibited year round.

Some streams are closed to all fishing (including dip netting) in spring to prevent damage to spawning fish and eggs.

Check for spring closures by stream or lake name in the following section.

Eastern Manitoba - Special Walleye Regulation for Area "A"

All walleye between 45 cm and 70 cm must be released in the area south of the Gammon-Bloodvein rivers to the south and west shores of the Winnipeg River, including the Manigotagan River upstream of highway 304, Lac du Bonnet, and the southern boundary of Whiteshell Provincial Park and from Lake Winnipeg to the Ontario border (excluding the Winnipeg River from the Pine Falls Dam to Lake Winnipeg).

◆ Special Walleye Regulation Applies

Southwestern Manitoba - Special Walleye Regulation for Area "B"

The walleye limit is 4 and all walleye shorter than 35 cm must be released south of highway 5 from the Saskatchewan border east to St. Rose du Lac, including all waterbodies west of highway 5 south to Neepawa, including all waterbodies south of highway 16 east to Gladstone and including all waterbodies west of highway 34 south to the US border;

Excluding, the Assiniboine River, Lake of the Prairies, Dauphin Lake tributaries, and Lake Wahtopanah and Little Saskatchewan River upstream to Riding Mountain National Park, including Rapid City Reservoir and Minnedosa Lake.

SPECIAL REGULATIONS FOR INDIVIDUAL WATERS

Basket Creek - closed to all fishing, including dip netting, from April 1 to and including May 8.

Beaver Lake - walleye limit is 2 and all walleye between 45 cm and 70 cm must be released.

Bell Lake - walleye limit is 2 and all walleye between 45 cm and 70 cm must be released. All pike over 75 cm must be released.

- ♦ Big Whiteshell Lake cisco limit is 6 and only one may exceed 45 cm.
- ♦ Black Lake walleye limit is 4.
- ♦ Booster Lake walleye limit is 4.

Chain Lakes - no motors, except electric motors, are allowed.

Crawford Creek - see Dauphin Lake.

◆ Crowduck Lake - walleye limit is 2. All smallmouth bass over 40 cm must be released.

Overflowing River - walleye limit is 4 and all walleye between 45 cm and 70 cm must be released. Closed to all fishing from April 1 to and including May 15.

Perch Lake - all smallmouth bass and trout must be released.

Porcupine Provincial Forest - walleye limit is 4. All pike over 75 cm must be released. See Bell, North Steeprock, Vini, and Whitefish lakes for specific regulations.

Proulx Creek and all other creeks and drains that intersect PR 328 to the east - closed to all fishing, including dip netting, from April 1 to and including May 8.

♦ Quesnel (Caribou) Lake - walleye limit is 4.

Rapid City Reservoir - see Wahtopanah Lake.

Red Deer River from Red Deer Lake to Lake Winnipegosis - walleye limit is 4 and all walleye between 45 cm and 70 cm must be released. Closed to all fishing from April 1 to and including May 15.

Red River from the Canada/US border to Lake Winnipeg and all tributaries between Lockport Dam and Lake Winnipeg - anglers may retain only 1 walleye longer than 70 cm per year. Licence holders who catch and retain one of these fish must immediately record the date on the back of their licence. The walleye/sauger limit is 4 and all walleye and sauger shorter than 35 cm must be released.

Red River from Lockport Dam to 1 km downstream - dip netting and seining for bait fish only, not suckers (excluding the Special Conservation Area); no bow fishing allowed.

Red River at St. Andrews Lock and Dam (Special Conservation Area for pelicans) - closed to all fishing and possession of fishing gear from April 1 to and including November 15. Boundary outlined below:

East: existing north-south chain link fence running along the top of the bank; North: a line from the existing east-west chain link fence, extending into the Red River to the point directly north of the centre of the first freestanding bridge pier;

South: the dam face to the centre of the first freestanding bridge pier; West: a line directly north of the centre of the first freestanding bridge pier to the point it intersects with the north boundary.

♦ Rice Lake - walleye limit is 4.

Shoal Lake (on the Ontario border) - all walleye/sauger must be released.

- ♦ Shoe Lake walleye/sauger limit is 4. Pike limit is 4.
- ◆ Siderock Lake walleye limit is 4.

Singush Lake - walleye limit is 2 and all walleye between 45 cm and 70 cm must be released. All pike over 75 cm must be released.

St. Malo Lake - no motors, except electric motors, allowed.

Turtle River from PTH 5 near Laurier to Dauphin Lake - see Dauphin Lake.

Valley River - see Dauphin Lake.

Vermilion River - see Dauphin Lake.

Verrall Lake - walleye limit is 2 and all walleye between 45 cm and 70 cm must be released.

Vini Lake - only 1 pike may exceed 75 cm.

Wahtopanah Lake and Little Saskatchewan River from the Rivers Dam upstream to Riding Mountain National Park, including Rapid City Reservoir and Minnedosa Lake - a limit of 4 walleye/sauger and all walleye/sauger between 45 cm and 70 cm must be released. That portion of Wahtopanah Lake and the Little Saskatchewan River from PTH 24 to the Trans-Canada Pipeline crossing on Wahtopanah Lake is closed to all fishing from April 1 to and including May 31.

♦ Wallace Lake - walleye limit is 4.

Waterhen Lake, Waterhen River, and all tributaries, including West Waterhen River, Little Waterhen River, and Snake River - walleye limit is 4. All pike over 75 cm must be released.

Wellman Lake - walleye limit is 2 and all walleye between 45 cm and 70 cm must be released. All pike over 75 cm must be released.

West Blue Lake - walleye limit is 4. No motors, except electric motors, allowed.

Whitefish Lake (in the Porcupine Forest) including the Marina Lagoon,

North Creek and Whitefish Creek - walleye limit is 2 and all walleye between 45 cm and 70 cm must be released. All pike over 75 cm must be released. North Creek closed to all fishing from April 1 to and including June 1.

♦ Whiteshell River from West Hawk Lake to Caddy Lake - trout limit is 0; closed to all fishing from November 1 to and including April 15.

Winnipeg River between the Manitoba/Ontario border and the Pine Falls Generating Station - closed to lake sturgeon fishing all year.

Winnipeg River from Pine Falls Generating Station to Lake Winnipeg to and including Traverse Bay - anglers may retain only 1 walleye longer than 70 cm per year. Licence holders who catch and retain one of these fish must immediately record the date on the back of their licence. The walleye/sauger limit is 4 and all walleye and sauger shorter than 35 cm must be released.

Wilson River - see Dauphin Lake.

William Lake - smallmouth bass limit is 2; only 1 may exceed 40 cm.

Please Do Not Litter

The fine for littering in Manitoba is \$204.

Protection of Privacy Act

Personal information collected on angling licences falls under the authority of The Fisheries Act (Chapter F90), Fishing Licensing Regulation 124/97 and will be used only for existing program activities, surveys and enforcement by Manitoba Agriculture and Resource Development and Conservation and Climate.

It is protected by the Protection of Privacy provisions of The Freedom of Information and Protection of Privacy Act. For questions about the collection, contact: 204-945-4170.

For Your Information

Manitoba Conservation Officers play an important educational role in relation to angling regulations. Officers check anglers on a regular basis and also periodically conduct roadside checkstops in co-operation with other enforcement agencies. To help make your angling experience enjoyable, please be aware of Manitoba's angling and Aquatic Invasive Species (AIS) regulations.

The following are some set, ticketable fines for common angling and AIS offences. Fines may be higher depending on the severity and/ or frequency of the offences. Restitution will apply to those who are convicted of illegally removing fish from the environment.

Using barbed hooks	\$52
Fishing without a licence	\$298
Over limit	\$102 plus
Transport live fish away from the water	\$486
Unattended line	\$52
Failure to carry your licence while fishing	\$174
Possession of crayfish	
Possession of AIS (e.g. zebra mussels)	\$1,296
Failure to dispose bait used in an AIS Control Zone	\$672
Bringing into Manitoba live bait	\$202

For more information on AIS set fines, visit: Manitoba.ca/StopAIS

Mercury in Fish

Although Manitoba has some of the cleanest waters in the world, all fish contain some mercury from natural sources. Human activities can cause further increases in these natural mercury levels. Fish from some areas may have elevated mercury levels.

For further information about mercury in fish and for recommended consumption rates, please visit: manitobafisheries.com, or phone Manitoba Agriculture and Resource Development at 204-945-6784.

Fish And Wildlife Enhancement Fund (FWEF)

FWEF supports projects, programs and studies designed to help ensure that Manitoba fisheries and wildlife resources remain healthy and productive.

The Fund also holds an annual art competition. The winning artwork is produced as a stamp on Manitoba fishing licences. Ten dollars from every licence sold is credited to FWEF to support fish enhancement initiatives and fish hatcheries.


For more information about FWEF, its programs, how to apply for funding or to purchase limited edition prints and stamps:

Visit FWEF.ca Email FWEF@gov.mb.ca Call 204.945.5156











Fly-In American Plan Lodge and 15 Remote Fly-in Outpost cabins.



"FIRST CLASS" Service and Accommodations; together with Fantastic Angling for Walleye,
Northern Pike and Smallmouth Bass.

If it's "A Hunt of a Lifetime" you desire, then consider one of our Fully Guided Black Bear or Moose Hunts.



Northwest Division Regulations

General Closure: May 1, 2020 to and including May 15, 2020. Season opens May 16, 2020 (refer to map on page 8 for Northwest Divisional boundaries).

- Barbless hooks must be used.
- From April 1 to and including April 30 and from May 16 to and including May 31, the walleye limit is 4.
- No live bait fish allowed.
- All lake trout over 65 cm must be released.
- All pike over 75 cm must be released.
- All walleye over 55 cm must be released.

HIGH QUALITY MANAGEMENT

High Quality Management Waters in the Northwest Division are listed below. All have limits of 4 walleye/sauger, 4 pike and 1 lake trout. These limits apply to all waterbodies in Grass River Provincial Park excluding Reed Lake (see Reed Lake regulation).

Alberts Lake Koblun Lake Rail Lake Bacon Lake Lac Aimee Sewell Lake Buzz Lake Loonhead Lake Snow Lake Cacholotte Lake McGhee Lake Squall Lake Centre Lake McLeod Lake Tait Lake Mikanagan Lake Tramping Lake Cook Lake Corley Lake Morgan Lake Twin Lake Crow Lake Niblock Lake Vickers Lake Deep Lake Norris Lake Wabishkok Lake Pineroot River Whitefish Lake Dolomite Lake Dow Lake Podruski Lake Woosey Creek File Lake Pothier Lake Woosey Lake

STOCKED TROUT LAKES

No bow fishing, dip netting or seining is allowed on stocked trout waters. Annual stocking lists are available from your local Manitoba Agriculture and Resource Development Office (see page 17).

The following stocked trout lakes are open to fishing all year. All pike and walleye caught in these waters from May 1 to and including May 15 must be released.

Amphipod Lake Kormans Lake Webster Lake

Barbe Lake One Portage Lake Foot Print Lake Scotty Lake

LAKE SPECIFIC REGULATIONS

Athapapuskow Lake - walleye limit is 4. The south end is closed to all fishing from September 15 to and including October 15. Quarry Bay and Quarry Bay Channel are closed to all fishing from May 1 to and including May 31. Pickerel Bay and Pickerel Bay Channel are closed to all fishing from May 1 to and including May 31.

Atik Lake - walleye limit is 4.

Bradley Lake - all smallmouth bass must be released.

Burntwood Lake - walleye limit is 4 and pike limit is 4.

Clearwater Lake - the west side is closed to all fishing from September 15 to and including October 15, on a line northeast from the end of Spawn Camp Point to the west side of the inlet of Pike Bay.

Dolomite Lake - closed to all fishing from April 1 to and including May 15.

Grass River - see Wekusko Lake for specific regulation.

Grass River from the CN rail line just north of Iskwasum Lake to the inlet of Reed Lake (including Iskwasum, Loucks, and Flag lakes) closed to all fishing from May 1 to and including May 31.

Kisseynew Lake and Kississing River from Kisseynew Lake to Kississing Lake - closed to all fishing from May 1 to and including May 31. On Kisseynew Lake the walleye limit is 4.

Kississing Lake and its tributaries, including Bartlett Lake - lake trout limit is 1, walleye limit is 4 and pike limit is 4. All non-residents of Manitoba who fish must be registered and staying with, and obtain a Special Angling Licence (free) from, a licensed Manitoba tourist operator with an allocation for this fishery.

Morgan Lake - closed to all fishing from May 1 to and including June 30.

Morton Lake - walleye limit is 2 and pike limit is 2. All non-residents of Manitoba who fish must be registered and staying with, and obtain a Special Angling Licence (free) from, a licensed Manitoba tourist operator with an allocation for this fishery.

Naosap Lake - walleye limit is 4.

Osborne Lake, Osborne Lake Creek and Wekusko Brook - walleye limit is 4 and pike limit is 4. Closed to all fishing from April 1 to and including June 30.

Pickerel Creek - closed to all fishing, including dip netting, from April 20 to and including May 15.

Reed Lake, including Krug Lake, Jackfish Lake, Jackfish Lake Creek, Woosey Creek between Reed Lake and Halfway Lake, and all other tributaries of Reed Lake, including Grass River from Flag Lake to Tramping Lake - the limits are 2 walleye, 2 pike and 1 lake trout.

Rocky Lake - walleye limit is 4. Goose Bay is closed to all fishing from November 1 to and including May 15.

Saskatchewan River from Grand Rapids Generating Station to 1 km downstream (tailrace channel) - closed to fishing all year.

Snow Creek from Compton Lake to Snow Lake - closed to all fishing from May 1 to and including May 31.

Three Finger Lake - walleye limit is 4.

Wabishkok Lake - closed to all fishing from May 1 to and including May 31.

Wekusko Lake - walleye/sauger limit is 4 and pike limit is 4. Herb Bay north of the hydro line on Wekusko Lake is closed to all fishing from April 1 to and including June 30. Grass River from the outlet on Wekusko Lake on a line from the mouth of Rex Creek, southeast to the southwest corner of Campbell Island to the rapids downstream (including Missipisew and Wuskatasko Rivers) walleye limit is 4 and pike limit is 4. Closed to all fishing from April 1 to and including

Whitefish Lake and Pineroot River from Whitefish Lake to and including Wabishkok Lake - closed to all fishing from May 1 to and including May 31.

Woosey Creek between Woosey Lake and Morgan Lake - closed to all fishing from May 1 to and including June 30.

Woosey Lake - closed to all fishing from May 1 to and including May 31.

PROTECT MANITOBA'S WATERS AND RESOURCES

STOPAQUATIC INVASIVE SPECIES

	IN THE OPEN-WATER SEASON BEFORE ENTERING A WATER BODY, you need to
	ensure watercraft (e.g., canoe, power boat) and water-related equipment (e.g., fishing gear, bait container) are free of AIS, aquatic plants (e.g., weeds, algae) and mud.
	 drain any residual water from the watercraft and water-related equipment on land away from the water body. This includes water in bait containers.
	 ensure the water-related equipment that were last used in another water body than the one you are entering are dried completely OR decontaminated.
AF1	FER EXITING A WATER BODY and at the shore, you need to
	remove AIS and aquatic plants (e.g., weeds, algae) from watercraft and water-related equipment.
	$\ \square$ drain all water from the watercraft and water-related equipment.
	$\hfill \Box$ open/remove drain plugs/valves and leave them open while transporting watercraft over land.
	EN LEAVING AN AIS CONTROL ZONE , in addition to the ng steps above, you need to
OXICI	obtain a Transportation Authorization if you cannot remove the AIS before leaving the shore.
	dispose of all remaining bait (e.g., live or dead) in the trash before leaving the shore.
	decontaminate watercraft and water-related equipment before placing them into another water body. Note: if returning to the same water body on the next trip,

To decontaminate in the open-water season, you can:

• visit a provincial Watercraft Inspection Station. There is no cost for this service.

OR

decontamination is not required.

• follow the Approved Decontamination Methods (Schedule B and C) in the Aquatic Invasive Species Regulation.

NEED MORE INFORMATION?

Manitoba.ca/StopAIS

or call (toll-free): 1-87-STOP AIS-0 (1-877-867-2470)

Be part of the solution and do your part.

In Manitoba:

- you must be free of AIS
- set fines for AIS offences are in effect year-round



IN THE WINTER (ICE-COVERED) SEASON... **BEFORE ENTERING** A WATER BODY, you need to...

	7 3	
	 ensure water-related equipment are free of AIS, aquatic plants (e.g., weeds), and mud. 	
	 drain any residual water on land away from the water body. This includes water in bait containers. 	•r
	ensure all water-related equipment (e.g., fishing gear, auger, ice scooper) that were last used in another water body than the one you are entering are dried completely (preferably indoors) OR decontaminated (e.g., let all items freeze outside for three days at -10°C or colder).	
AFT	FER EXITING A WATER BODY and at the shore, you need to	
	remove AIS and aquatic plants (e.g., weeds) from water-related equipment.	
	 drain all water. This includes water in bait containers. Note: water in its frozen form does not need to be removed. 	
WHE	EN LEAVING AN AIS CONTROL ZONE , in addition to the	
exitir	ng steps above, you need to	
	$\ \ \ \ \ \ \ \ \ \ \ \ \ \ \ \ \ \ \ $	re.
	decontaminate all water-related equipment (e.g., fishing gear, auger, ice scooper) before placing them into another water body. Note: if returning to the same water body on the next trip, decontamination is not required.	∍r
	To decontaminate in the winter, you can:	
	 freeze all water-related equipment for at least three days at -10°C or colder. 	

OR

• follow the Approved Decontamination Methods (Schedule C) in the Aquatic Invasive Species Regulation.

AND ensure all water-related equipment are dried completely **before** placing them into **another** water body.



North Central Division Regulations

General Closure: May 1, 2020 to and including May 15, 2020. Season opens May 16, 2020 (refer to map on page 8 for North Central Divisional boundaries).

- · Barbless hooks must be used.
- · No live bait fish.

HIGH OUALITY MANAGEMENT

High Quality Management Waters in the North Central Division are listed below. All have limits of 4 walleye/sauger, 4 pike and 1 lake trout and all pike over 75 cm, all walleye over 55 cm and all lake trout over 65 cm must be released.

Alto Lake Witchai Lake) Numakoos Lake Paint Lake and its Burge Lake Hunter Lake **Black Trout Lake** Joey Lake tributaries Border Lake Lasthope Lake Plumbtree Lake Chicken Lake Laurie Lake Preston Lake Clarke Creek and Lake Laurie River (from Pyta Lake Conlin Lake Sask. border east to Running Bear Lake Cousins Lake the railway line) Sickle Lake Dafoe Lake Leftrook Lake Teal Lake Dunphy Lake Little Brightsand Lake Tenklei Lake Eager Lake Little Chipewyan Lake Tod Lake Eden Lake Tractor Lake Frances Lake MacGranachan Lake Turnbull Lake Ghost Lake Matheson Lake Van Lake Vanderkerckhove Lake Goldsand Lake McGavock Lake Mooswa Creek and Lake Velde Lake Goose Hunting Lake Grass River (from Motrik Lake Willis Lake Bald Eagle Lake to Nesbitt Lake Zed Lake

STOCKED TROUT LAKES

No bow fishing, dip netting, or seining are allowed on stocked trout waters. Annual stocking lists are available from your local Manitoba Agriculture and Resource Development Office (see page 17). The following stocked trout lakes are open to fishing all year. All walleye and pike caught in these waters from May 1 to and including May 15 must be released. No motors, except electric motors, are allowed on those marked with an *.

Bowden Lake Esker Lake No.2 Little Troy Lake Crater Lake * Gemmell Lake * Mid Lake Hidden Lake * Digney Lake Upper Ospwagan Lake Esker Lake No.1 Leaf Lake

LAKE SPECIFIC REGULATIONS

Fish Lake and Setting Creek (Fish Creek) and including that part of Setting Lake within 2 km of the mouth of Setting Creek - closed to all fishing from March 15 to and including July 15.

Kiski Lake and Kiski Creek - closed to all fishing from May 1 to and including July 15.

McLaren Creek - closed to all fishing from May 1 to and including May 31.

Nelson River and its tributaries downstream of Kettle Generating Station - closed to brook trout fishing from September 1 to and including September 30.

Nelson River and its tributaries from Whitemud Falls (outlet of Cross Lake) to Kelsey Generating Station, including Duck and Sipiwesk lakes - closed to lake sturgeon fishing from May 1 to and including June 15. Within that area; a portion of the Nelson River extending 8 kms upstream and 8 kms downstream of the mouth of the Landing River, including the Landing River is closed to lake sturgeon fishing all year.

Owl Creek - closed to all fishing from May 1 to and including May 31. Thompson Creek - closed to all fishing from May 1 to and including May 31. Velde Creek (including Joey Creek) - closed to all fishing from May 1 to and including May 31.

Wintering Lake - walleye limit is 4.

Northeast Division Regulations

Generally open to angling all year (refer to page 8 for Northeast Divisional boundaries).

- Barbless hooks must be used.
- · No live bait fish.

HIGH QUALITY MANAGEMENT

High Quality Management Waters in the Northeast Division are listed below. All have limits of 4 walleye/sauger, 4 pike and 1 lake trout, and all walleye over 55 cm, all pike over 75 cm, all lake trout over 65 cm and all Arctic grayling over 40 cm must be released. Only single, barbless hooks may be used on those waters marked with an *.

Acheetamo Lake Aikens Lake Amphibian Lake Anishinabe Lake Apisko Lake * Askey Lake Assapan Lake Assinika Lake * Bagg Lake Bain Lake * Bangle Lake Baralzon Lake Bear Lake Bear Head Lake Rennett Lake Black Currant Lake * Blevins Lake Bolton Lake * Booth Lake Brad Lake Brisebois Lake Brownstone Lake Burnie Lake Campbell Lake Caron Lake Carr-Harris Lake River) Carroll Lake * Chatwin Lake * Corbett Lake Cobham River (from the border downstream to Elliot Lake) Commonwealth Lake Craven Lake * Cuddle Lake Douglas Lake Eakins Lake Eardley Lake Edmund Lake Egenolf Lake Elliot Lake Fairy Rock Lake Fishing Lake Nejanilini Lake * Fort Hall Lake Nicklin Lake North Knife Lake Gammon River

Gods Lake * Goose Lake Gunisao Lake Harrop Lake Head Leaf Lake * High Hill Lake Holmes Lake Horseshoe Lake Jensen Lake Ioint Lake * John Osborn Lake Kagipo Lake Kakeenokamak Lake Kanapakaksis Lake * Kapusta Lake * Kasmere Lake Kautunigan Lake Keschismeeneko Kistigan Lake Knee Lake Lewis Lake Little Duck Lake Little Stull Lake Long Lake (Berens MacLeod Lake * MacMillan Lake McMurray Lake Manapaywi Lake Mantricia Lake Maria Lake Max Lake Meat Lake Molson Lake including Paimusk Creek and all other tributaries Munroe Lake * Muskasew Lake * Muskosemunomin * Nahili Lake

* Nueltin Lake Opiminegoka Lake Otter Lake Pelletier Lake Poplar River (from Wrong Lake to Ontario border) * Pritchard Lake * Putahow Lake * Putahow River (between Putahow Lake and Nueltin Lake) * Ragged Basin Lake Recluse Lake Red Willow Lake Rorke Lake Sasaginnigak Lake Sawdon Lake Semmens Lake * Shannon Lake * Silsby Lake * Snyder Lake South Knife Lake Sparrowhawk Lake Stag Lake Stevens Lake Stull Lake * Thanout Lake * Thlewiaza River (from Fort Hall Lake to Nueltin Lake) Thomas Lake Thunder Lake * Tice Lake * Timewe Lake Tseeteli Lake Utik Lake Viking Lake Warrington Lake Waskaiowaka Lake Wendigo Lake Whiskey Jack Lake Wrong Lake

LAKE SPECIFIC REGULATIONS

Bear Lake - all non-residents of Manitoba who fish must be registered and staying with, and obtain a Special Angling Licence (free) from, a licensed Manitoba tourist operator with an allocation for this fishery.

Berens River from the mouth upstream to Sturgeon Falls, including the Etonami River upstream to Makik Falls and including the North Etonami River upstream to Miskomapinna Rapids - closed to all fishing from April 6 to and including May 8.

Bloodvein River from the mouth upstream to Meekisiwi Rapids closed to all fishing from April 6 to and including May 8.

Bradbury River - closed to all fishing from April 6 to and including May 8.

Gods Lake - all non-residents of Manitoba who fish must be registered and staying with, and obtain a Special Angling Licence (free) from, a licensed Manitoba tourist operator with an allocation for this fishery. A High Quality Management Lake.

Gods River (from Gods Lake to Great Bear Falls) - all brook trout must be released.

Molson Lake and its tributaries (except Paimusk Creek) - closed to fishing from May 1 to and including May 15. All non-residents of Manitoba who fish must be registered and staying with, and obtain a Special Angling Licence (free) from, a licensed Manitoba tourist operator with an allocation for this fishery. A High Quality Management Lake.

Nelson River and its tributaries - closed to brook trout fishing from September 1 to and including September 30.

Nueltin Lake - all non-residents of Manitoba who fish must be registered and staying with, and obtain a Special Angling Licence (free) from, a licensed Manitoba tourist operator with an allocation for this fishery. A High Quality Management Lake.

Paimusk Creek - closed to fishing from May 1 to and including May 31. All non-residents of Manitoba who fish must be registered and staying with, and obtain a Special Angling Licence (free) from, a licensed Manitoba tourist operator with an allocation for this fishery. A High Quality Management Water.

Pigeon River from the mouth upstream to Sturgeon Falls - closed to all fishing from April 6 to and including May 8.

Utik Lake - all non-residents of Manitoba who fish must be registered and staying with, and obtain a Special Angling Licence (free) from, a licensed Manitoba tourist operator with an allocation for this fishery.

Angling Programs in 2020/2021

Below is a list of activities to be held in Manitoba in 2020 and 2021 that provide people with opportunities to learn more about angling. For additional information, see page 18 for a list of websites to visit.

FAMILY FISHING WEEKENDS

Summer and Winter Family Fishing Weekends will be held on June 13-14, 2020 and February 13-15, 2021, across Manitoba (excluding federal parks). During these weekends, people wishing to fish may do so without acquiring a licence. All other rules and regulations will apply. Conservation limits apply to those angling without a licence, who would normally require one. Please note specific lake regulations. For more information, call 204-945-6784.

WINNIPEG FISH FESTIVAL

Winnipeg's Community Services Department and Manitoba Agriculture and Resource Development, with assistance from the Manitoba Wildlife Federation, will again be holding the annual Winnipeg Fish Festival on July 18, 2020 at The Forks. Come celebrate the festival's 25th year and experience a variety of activities including kids' casting lane, hourly prize draws for kids, fish seminars, and much more. The Festival starts at 11:00 am and admission is free. For more information please call 311 or toll free 1-877-311-4974.

BECOMING AN OUTDOORS WOMAN

On June 5-7, 2020, the Manitoba Wildlife Federation is again offering a workshop designed for women to learn a multitude of outdoor skills. The workshop is directed towards beginners or those who may wish to try a new activity. Angling is one of the many topics offered. For more information on this workshop and other activities and programs, such as the Manitoba Recreational Fishing League for youth, contact the Manitoba Wildlife Federation office at 204-633-5967 or visit: mwf.mb.ca.

Fishing Regulations and Status Indian People

The Natural Resources Transfer Agreement, which forms part of the Constitution Act (1930), provides that Indian people have the right to fish for food on all unoccupied Crown lands and on any other lands to which they may have a right of access.

Recognizing the Treaty and constitutional rights of Indian people, Manitoba Agriculture and Resource Development considers that status Indians:

- Do not require a licence to fish for food by angling or other means.
- Do not require an angling licence to fish for recreational purposes or to participate in a competitive fishing event, but must follow all regulations when not fishing for food.
- Are not subject to gear restrictions such as the use of gill nets or the number of lines that can be used by angling, however, any unattended gear must be clearly marked with the owner's name and treaty number.
- Except for conservation closures, are generally not restricted to seasons, limits or areas.
- May angle in stocked trout waters but may not use nets or other methods of fishing.
- May not block more than two-thirds of a river or stream with a net or other device.
- May not fish within 23 metres of a fish ladder or fishway.
- May not sell fish caught under status Indian fishing rights or give fish to a non-Indian person.
- May transport fish from the catch point directly to their nearest
- Must obtain a Fish Transportation Loadslip if fish in excess of a regular limit are to be transported to a location other than their nearest residence.
- While employed as guides or outfitters, may not fish using their treaty or constitutional rights in any manner that could benefit their employer or their business.
- When exercising their rights, are required to carry proof of status. Non-Indian people may accompany Indian people that are fishing but may not help them to exercise their food fishing rights. For example, non-Indian people could not set or lift nets, however, they could assist in transporting fish while accompanying a status Indian person.

For more information, please contact the nearest Manitoba Agriculture and Resource Development Office, or telephone 204-945-6784 in Winnipeg, 1-800-214-6497 outside Winnipeg or visit: manitoba.ca.

Manitoba Agriculture and Resource Development Offices

• • • • • • • • • • • • • • • • • • •	
Head Office (Winnipeg)	204-945-6784
Eastern Region (Lac du Bonnet)	204-345-1450
Western Region (Dauphin)	204-648-6696
Western Region (Swan River)	204-734-8350
Central Region (Gimli)	204-642-6070
Northwest Region (The Pas)	204-620-5311
Northeast Region (Thompson)	204-677-6648
For general information please call 204-945-6784	or 1-800-214-6497


TURN IN POACHERS (TIP) LINE 1-800-782-0076


Common Manitoba Fish Species
































Come Catch Us On the Web




Manitoba Recreational Fishing League	mwf.mb.ca
Walleye Anglers Association of Manitobawalleyea	nglers.mb.ca/
Mid-Canada Marine and Powersports Dealers Assoc	mmpda.ca
Manitoba Youth Angleryı	outhangler.ca
Intermountain Sport Fish Enhancement	isfe.ca
Manitoba Fly Fishers Association	mffa.org
Swan Valley Sport Fishingswanvalleyspo	rtfishing.com

Master Angler Program **Travel Manitoba**

anglers.travelmanitoba.com





Length Requirements

	d+mainimin M
Species	MINITINITI Length
Arctic Char	51 cm (20 in)
Arctic Grayling	46 cm (18 in)
Black Crappie	30.5 cm (12 in)
Brook Trout	51 cm (20 in)
Brown Trout	51 cm (20 in)
Bullhead	30.5 cm (12 in)
Burbot	76 cm (30 in)
Common Carp	76 cm (30 in)
Channel Catfish	86.5 cm (34 in)
Freshwater Drum	61 cm (24 in)
Goldeye	35.5 cm (14 in)
Lake Sturgeon	109 cm (43 in)
Lake Trout	89 cm (35 in)
Lake Whitefish	56 cm (22 in)
Largemouth Bass	46 cm (18 in)
Mooneye	35.5 cm (14 in)
Muskellunge	79 cm (31 in)
Northern Pike	104 cm (41 in)
Rainbow Trout	51 cm (20 in)
Rock Bass	25.5 cm (10 in)
Sauger	46 cm (18 in)
Smallmouth Bass	46 cm (18 in)
Splake	51 cm (20 in)
Sucker	46 cm (18 in)
Sunfish	18 cm (7 in)
Tiger Trout	51 cm (20 in)
Tullibee (Cisco)	40.5 cm (16 in)
Walleye	71 cm (28 in)
White Bass	38 cm (15 in)
Yellow Perch	33 cm (13 in)

Master Angler Awards Program Rules and Regulations

- Registered fish must be caught in Manitoba in accordance with provincial angling regulations.
- Anglers must use a hook and line to make the catch.
- Photo Requirements:
- measurement photo of the entire length of the fish against a ruler, measuring tape or bump board to qualify for a Master Angler All submissions must have a horizontal Award
- An action photo is optional, but highly encouraged.
- We will not accept submissions with images showing vertical gill, eye, weigh scale or fish stringer holds.
- · We will not accept catches with pictures of frozen fish declared as released
- thumbnails or a screen capture from a mobile device or desktop computer. · We will not accept photos that are
- · Photos with blood in them will not be posted on the Master Angler website.
- become the property of Travel Manitoba and may be used for publishing on the web site Please note that all pictures provided will or in published materials.
 - entry form available for download on Master Angler Awards website. Mail-in submissions or Master Angler mobile app. Official paper Qualifying fish must be submitted digitally through the Master Angler Awards website must meet all requirements in rule #3.

- and reserves the right to request additional indge as to the acceptance of the entries, information and requirements as may be 5. Travel Manitoba will be the sole and final deemed necessary in the best interest of the program.
- Submissions need to be made within one year of the catch to be eligible for an award.
- angler, but certificates will be presented for all qualifying fish. Different specialist badges will Only one bronze, silver, or gold badge and release crest will be awarded to any one be awarded for each species (one per species).

The Manitoba Master Angler Program For more information contact:

Email: MasterAngler@travelmanitoba.com Website: anglers.travelmanitoba.com Tel: 1-800-665-0040

Digital Certificates

for all non-level achieving catches and catch printed certificate, they may request one by will receive a digital copy of their certificate and release recognition. If anglers prefer a for the one-time "First Master Angler" and will continue to receive a mailed hard copy contacting Master Angler directly. Anglers All anglers who provide an email address when a new level or specialist badge is

16 32 220 674

the program encourages kids to get hooked on fishing Geared toward children 12 years of age and younger and gain a little recognition. It's easy and it's fun!

a certificate of achievement. There is no length requirement parents, apply online with a photo. Travel Manitoba will send the L'II Angler a one-time embroidered crest and When little anglers catch their first fish, they, or their

and the fish can be any of the qualifying species found in Manitoba.

For more information or to enter your catch, go to anglers.travelmanitoba.com

Discover exceptional **FISHING** in the heart of Canada

EPIC EXPERIENCES

Our website is your #1 source for all things fishing in Manitoba.

huntfishmanitoba.com

BIG IDEAS

Check out our blog for informative articles, photo essays and inspiring videos. Our Facebook, Instagram and YouTube offer hours of exclusive content.

- ▶ Blog: huntfishmanitoba.com/blog
- Facebook: Fishing & Hunting in Manitoba
- Instagram: @huntfishmb
- YouTube: youtube.com/huntfishmb

DIRECT TO YOUR INBOX

Get monthly e-newsletters packed with stories, current hot bites, contests and more.

huntfishmanitoba.com/newsletter-signup

MASTER ANGLER PROGRAM

Download our app to be part of one of North America's most popular fishing recognition programs.

anglers.travelmanitoba.com








Your life-changing adventure starts here!

Join **Lazy Bear Expeditions** and explore the wild wonders of the Arctic landscape around **Churchill, Manitoba**. Get **up north and personal** with the unique residents of this amazing area and experience first-hand some of the most spectacular scenery in the world.

In summer, travel by boat along the **Hudson Bay** coastline to view magnificent **Polar Bears** and listen to the underwater song of the thousands of friendly and curious **Beluga Whales**.

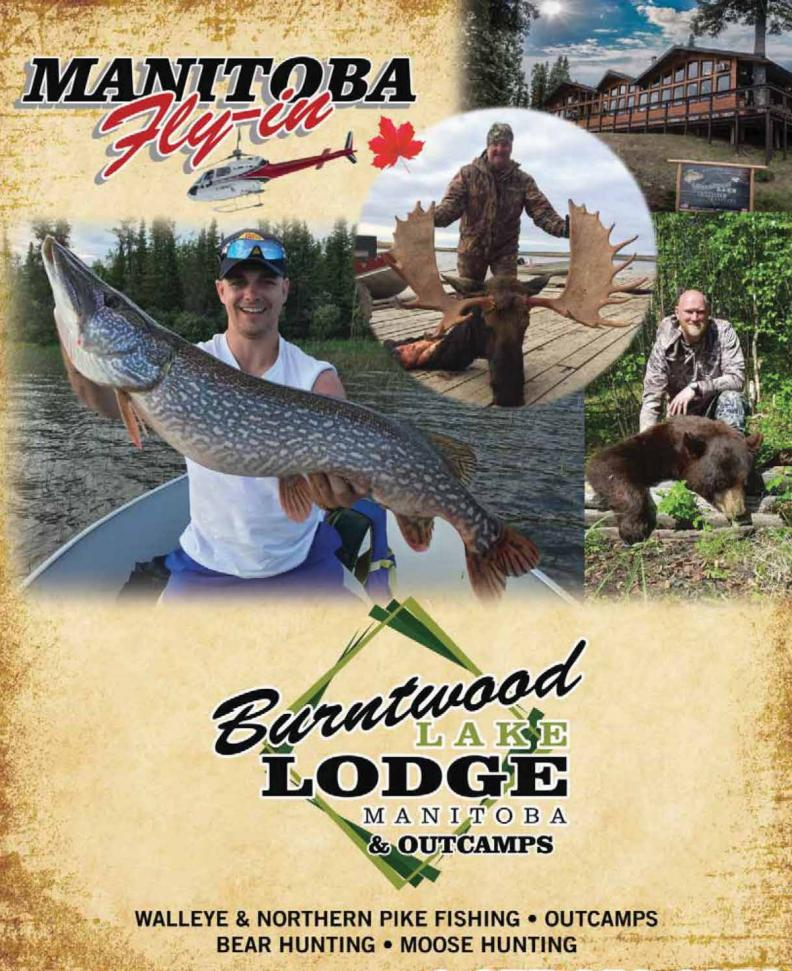
And, finally, after an invigorating day experiencing your thrilling outdoor arctic adventure, return to the warm, inviting coziness of the unique **Lazy Bear Lodge** to relax and enjoy our Northern hospitality!











www.burntwood.com • 1-877-358-2259



Ride the Waves in Comfort with



Smooth Moves°

Go Ahead... Make Waves

No matter what the wave conditions Smooth Moves has your back.

Two suspension systems to ensure every boat ride is comfortable.

Isn't it time you wave goodbye to back pain?

AIR

Pneumatic suspension with a built in air compressor that adjusts at the touch of a button



Ultra

Mechanical suspension with four springs and a hydraulic shock



Smoothmovesseats.com











Together, we're helping kids soar.

Wings Over Kississing proudly supports Fish Futures through the Fish Winnipeg Program. Children, who would otherwise not have the chance to go fishing, receive a variety of fishing experiences, as well as a new rod and reel so they can keep on fishing in the future. Now that's making a "reel difference"!

Visit us at wingsoverkississing.com





A. Klassing Family Company

AIKENS LAKE

WILDERNESS LODGE





ROOKE ALL-FEMALE ANGLER FEMALE YOUTH HEAVEST IRONMAN **EXCEL MENTORSHIP** TEAM MIXED RIG TOP TOP OF THE OF THE TEAM ANGLER ANGLER FISH WEIGHT CHALLENGE HOAY 2-DAY AWARD OF THE TEAM AWARD ANGLER YEAR YEAR OF THE OF THE OF THE AWARD ANGLER YEAR YEAR YEAR YEAR Plus Runner Up and additional category awards!

The Central Walleye Trail (CWT) is a volunteer run, not-for-profit organization dedicated to providing anglers For details, visit in Central North America with an exciting and competitive fishing trail experience. Through our sponsors, www.centralwalleyetrail.com tournaments and dedicated organizing committee, the CWT will continue to develop. or follow us on 3: enhance and promote sport fishing for our anglers and our communities. CWT - Central Walleye Trail

Sign up today and join in on the fun and prizes Fish one, some or all tournaments!

RAFFERTY RESERVOIR WEYBURN, SK MAY 16 & 17, 2020

WALLEYE MASTERS CUP FALCON LAKE, MB JUNE 6, 2020

RUSSELL LIONS PRAIRIE CLASSIC LAKE OF THE PRAIRIES, MB JUNE 13 & 14, 2020

DRYDEN WALLEYE MASTERS DRYDEN, ON JUNE 20 & 21, 2020

CAPE COPPERMINE LAC DU BONNET, MB JUNE 27, 2020

KENORA WALLEYE OPEN KENORA, ON JULY 4 & 5, 2020

CALLING LAKES CLASSIC FORT QU'APPELLE, SK SEPTEMBER 5 & 6, 2020

> MADGE LAKE WALLEYE CUP MADGE LAKE SK **SEPTEMBER 19, 2020**

VOYAGEURS WALLEYE CLASSIC PINE FALLS, MR. OCTOBER 10 & 11, 2020

> **WALLEYE MASTERS CUP** RED RIVER, MB **SEPTEMBER 26, 2020**



Mont-Ridina

NOTICE TO ANGLERS

Specific regulations apply when fishing in Riding Mountain National Park (RMNP) including:

- · Possession of a RMNP fishing permit
- No use or possession of barbed hooks
- . No use or possession of lead tackle weighing less than 50 grams
- No use or possession of leeches or minnows as bait
- · Mandatory watercraft inspection for aquatic invasive species (including canoes, kayaks, paddleboards, inflatables, etc.) For a complete list of regulations, see Riding Mountain National Park Fishing Regulations: parkscanada.gc.ca/riding or 204-848-7275

À L'ATTENTION DES PÉCHEURS

Des règlements spécifiques encadrent la pratique de la pêche au parc national du Mont-Riding (PNMR). Vous êtes notamment tenu de :

- Posséder un permis de pêche du PNMR valide
- · Ne pas utiliser ou posséder d'hameçons à ardillons
- Ne pas utiliser ou posséder de lests en plomb de moins de 50a
- Ne pas utiliser ou posséder des sangsues et des poissons comme
- Faire l'inspection obligatoire de votre embarcation pour les espèces aquatiques envahissantes (incluant les canots, kayaks, planche à pagaie, gonflables, etc.)

Pour la liste complète, veuillez consulter le Résumé des règlements sur la pêche au Parc national du Mont-Riding : parcscanada.gc.ca/riding ou 204-848-7272



WE'LL POINT THE WAY

CanadaMapSales.com is your one-stop internet shopping centre for maps from across Canada. We have maps to guide you as you hike, sail, fish and explore.

We offer:

- Topographic maps
- **Boating charts and** angling maps
- Aeronautical charts
- Wall maps
- Posters and books
- Highway maps & atlases
- Canoe route maps
- Hiking trail maps
- Land ownership maps
- **Backroad mapbooks**

Many of the maps you need are now available on waterproof paper.

Order online at canadamapsales.com or call toll free 1-877-627-7226.













STAY ON YOUR SPOT WITH SPOT-LOCK: THE MOST ACCURATE GPS ANCHOR EVER.

You know where fish are biting. We know how to keep you there. Check out Spot-Lock, the most accurate GPS anchor ever, only on i-Pilot ® and i-Pilot Link™. And only from Minn Kota®.

AVAILABLE ON:





) minnkotamotors.com/SpotLock 🖪 🗇 🔽 🖸



Come visit us for all your fishing needs at our two convenient locations:

10 Keenleyside Street, Winnipeg, MB Phone: (204) 221-7488

Hours: Monday - Saturday: 8 am to 8 pm Sunday: 10 am to 5 pm

702 Lakeview Drive, Kenora, ON Phone: (807) 468-4637

> Hours: Monday - Wednesday: 8 am to 6 pm Thursday - Saturday: 8 am to 8 pm Sunday: 8 am to 5 pm



Shop in-store or on-line at www.sportsheadquarters.ca

ALUMA ratt



Smooth, quiet and responsive. That's what you want in a boat, and that's what Alumacraft delivers.





ALUMACRAFT has something for every BOATER and for every BUDGET.

As Canada's fastest growing aluminum fishing boat brand, we are as obsessed with fishing as you are and we have the boats to prove it; offering a diverse product line up from 20.5 foot fishing machines all the way down to canoes and everything in between.

BUILDING LEGENDARY BOATS AND CREATING MEMORIES SINCE 1946



FAMILIES

We're about family, and fishing buddies, and everyone who makes up the great community of boating and enjoys the peace and exhibitation of a day on the water.



FISHING

Fishing is the genesis of our business and the core of our passion. Our boats are designed and built by fishing enthusiasts for fishing enthusiasts.



FOREVER

Many of our customers' parents and grandparents owned an Akumacraft. They stick with us because we've been a part of their family and memories for generations. The quality we put into our boats builds trust that lasts forever.

VISIT YOUR LOCAL DEALER TODAY



925 Lagimodière Blvd - Winnipeg, MB - (204) 233-3667

EVINRUDE.

www.EnnsBrothers.com www.ALUMACRAFT.com



www.pfluegerfishing.com



© 2020 Pure Fishing Inc.

"Everything for Sport Fishing"

Visit our mobile friendly thefishinhole.com

or call us at 1.800.661.6954

Retail stores in: Edmonton | Saskatoon | Winnipeg | Calgary



THEFISHINHOLECANADA



THEFISHINHOLECA

the fiship hole